# Yahara Chain of Lakes Lake Level Task Force Updates

August 22, 2019

## **Current Water Levels**

Lake	Date	Lake Level	Summer Min	Summer Max	100-year
Mendota	8/22/2019	850.65	849.60	850.10	852.8
Monona	8/22/2019	846.69	844.70	845.20	847.7
Waubesa	8/22/2019	846.32	844.50	845.00	847.0
Kegonsa	8/22/2019	843.66	843.00	843.50	845.2

### https://lwrd.countyofdane.com/Lake-Levels



# Number of Days within Summer Minimum and Maximum Levels

### March 1 – October 31 (244 Days)

### March 1 – August 22 (174 days)

Lake	Average (2008-2018)	2019
Mendota	75	21
Monona	51	11
Waubesa	61	13
Kegonsa	87	13
Stoughton Dam		172

## **Slow No Wake Status**

#### Slow-no-wake

#### **Current Emergency Orders**

7/19/2019 - Emergency Slow-no-wake orders have been issued for the following lake(s): Squaw Bay (Entire Surface),

• Please note: Slow-no-wake will be effective sunrise July 20, 2019. Slow-no-wake will be rescinded when Lake Monona water level is at or below elevation 846.40' for 5 consecutive days.

**Executive Order** 



#### Slow-no-wake Restriction Map

Green Lake = Normal Slow-no-wake Restrictions


Yellow Lake = Emergency Order: slow-no-wake within 500 feet of shore

Red Lake = Emergency Order: slow-no-wake entire surface area

https://lwrd.countyofdane.com/slownowake#

## **Aquatic Plant Harvesting**

Purchased two new aquatic plant harvesting machines

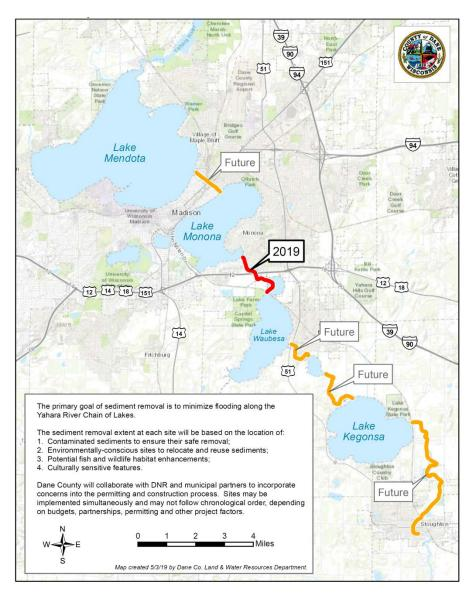




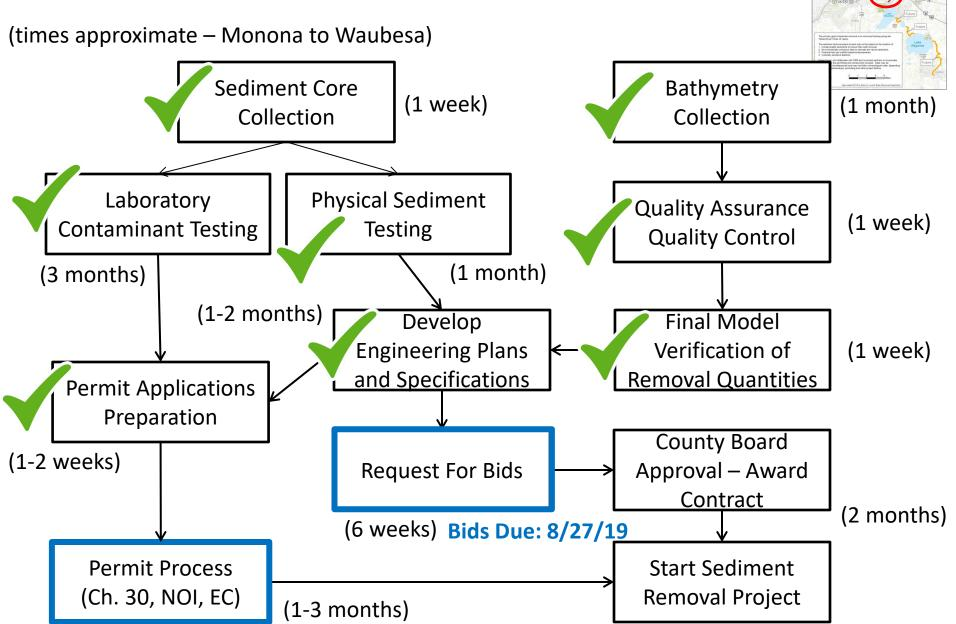




## Task Force Recommendation Status: Sediment Removal



## **2019 Sediment Removal**



## **Future Sediment Removal**

